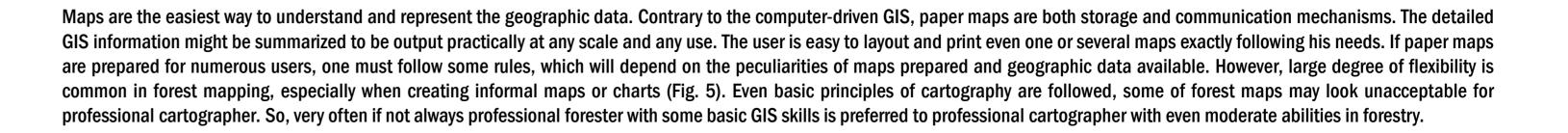
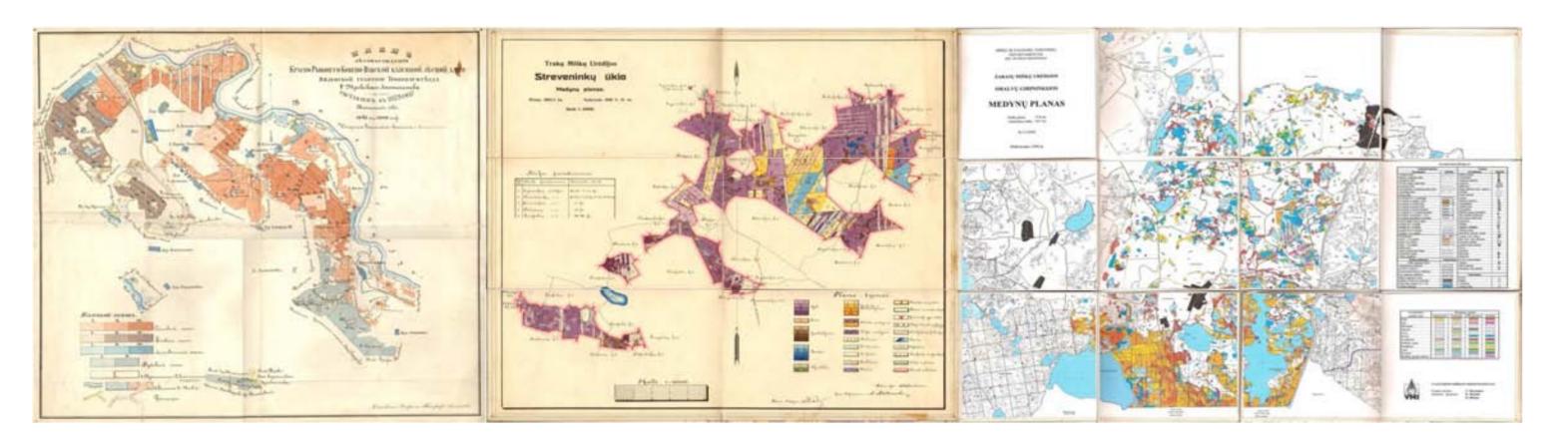
# FOREST MAPPING IN LITHUANIA: THE ROLE OF GEOGRAPHIC INFORMATION S's (Science, Systems and Studies)

#### Introduction

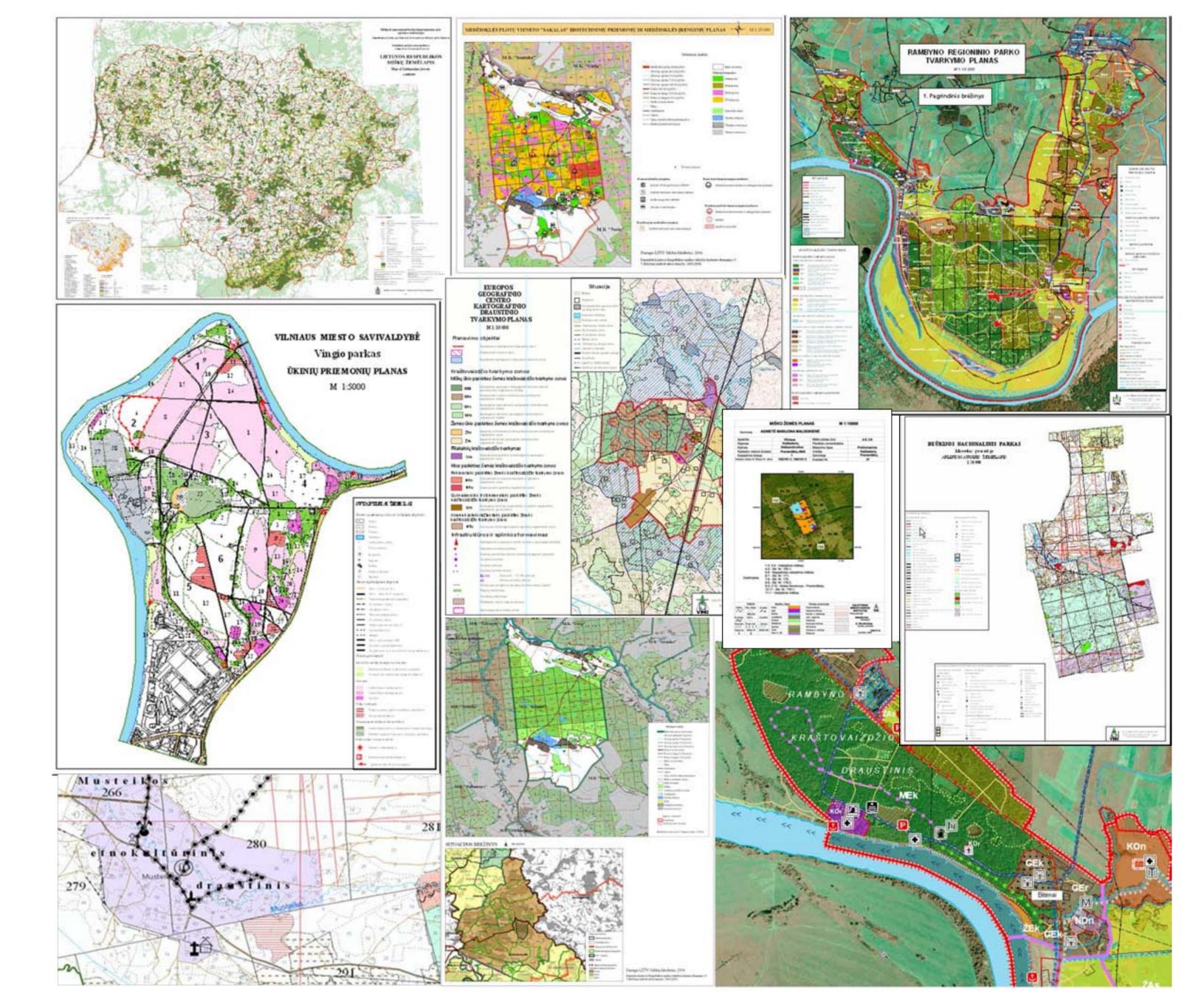
There is quite common opinion in a GIS community that mapping is less important than the geographic analysis and that professional GIS users manipulate the numbers but not the nice pictures. Contrary, the cartographer who needs GIS as a tool for map production does not use it for sophisticated analysis and modelling. And this is quite obvious – the cartographer is not a forester, urban planner or biologist and he or she does not necessarily need GIS for sophisticated and rather specific analysis. The aim of this presentation is to discuss the role of GIS as a set of tools or solutions (i) within the frames of forest inventory and management planning, resulting in forest resource information and detailed management prescriptions for some period (Systems), (ii) some fundamental issues raised by the use of GIS and related technologies, such as spatial analysis, map projections, accuracy issues and scientific representation (Science). And, (iii) both systems and science are impossible without systematic study of the use of geographic information (Studies).





#### Fig. 1. Forest stand maps developed for three different generations: years 1879, 1930 and 1998

Forest mapping in Lithuania is based nowadays on the database-driven cartography approach (Fig. 2). Such approach means that the development of databases of the forest resource databases takes place first. Database-oriented approach simplifies and facilitates the generation and maintenance of the product and ensures the data consistency. The database can be used later for multiple cartographic products by employing different symbol schemas. The lists of digital maps and charts produced are easy to modify. Main advantage of such approach is flexibility in choosing the content and structure of hard- and softcopy outputs, which is difficult to clearly define in advance.



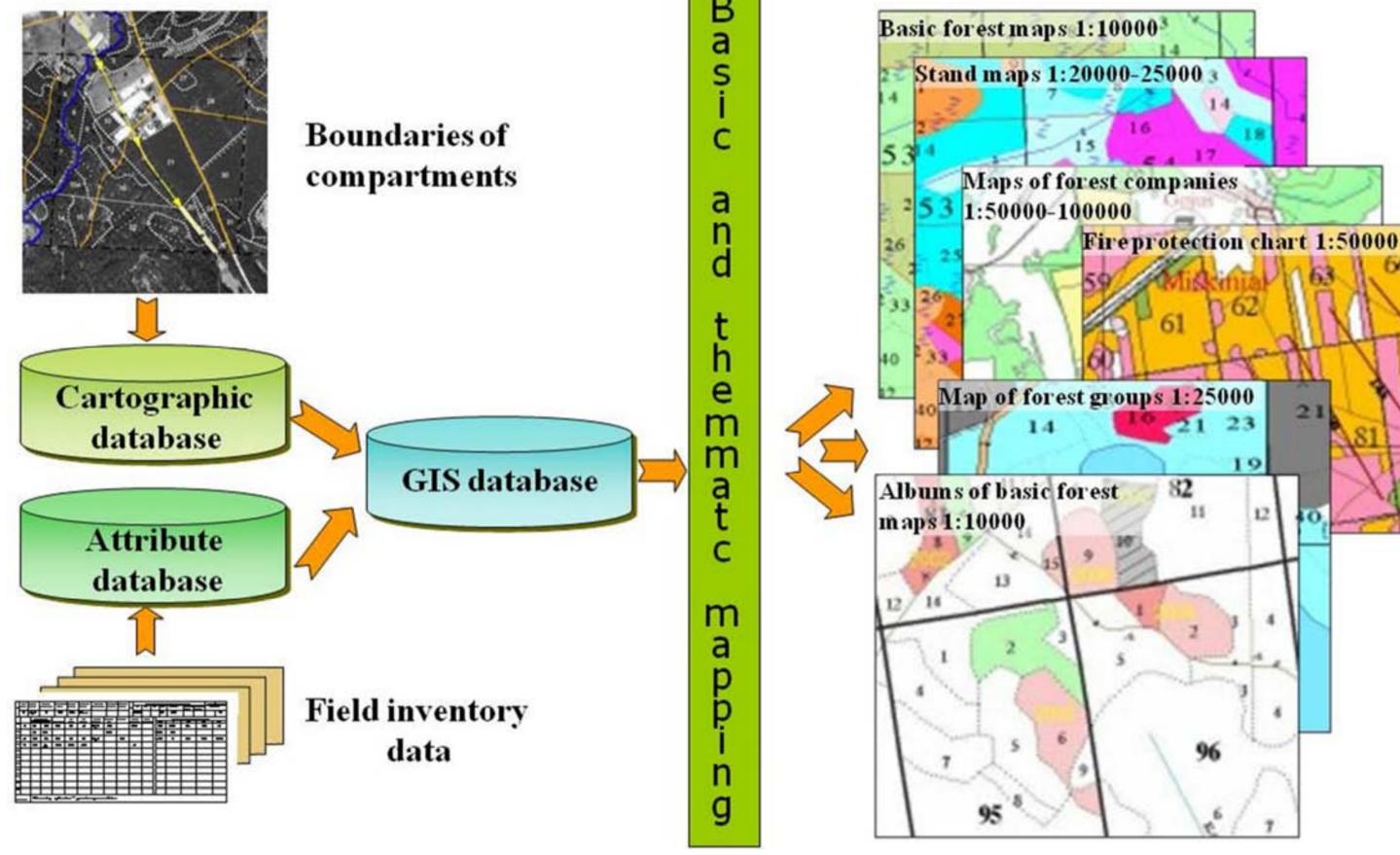


Fig. 2. The database-driven cartography approach in Lithuanian forest mapping

## 2. "How is it made"?

Lithuanian forest inventory and management planning, including the forest mapping, is based on a combination of interpretation of aerial photos and conventional field work since 1950s. GIS is used since 1995. Main features of forest inventory, putting out the database of forest resources, are the following (Fig. 3): techniques.

Collection of all available information to be used for possibly objective singlingout of the forest inventory units - forest stands (old forest maps, remote sensing data (e.g. CIR orthophotos), general GIS databases (e.g. GDB10LT) and

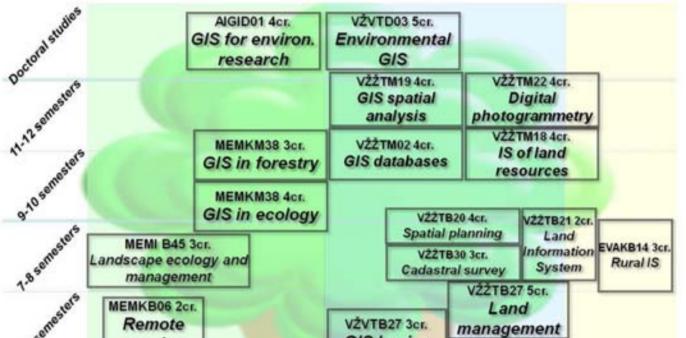


#### Fig. 5. Some examples of non-standard forest maps

## 4. GIS as Geographic Information Studies

Introduction of GIS in forest inventory and management planninghas set new requirements for the skills of forestry people, no matter they are GIS developers users or just viewers. At first glance, the overall level of GIS techniques in Lithuanian forestry is rather high. However, the progress was based on the efforts of several professionals, employed by Forest Inventory and Management Planning Institute and Forest Survey Service (today State Forest Service).Competence in GIS among professional foresters is remains rather low. Lithuanian University of Agriculture has accepted the challenge to solve this issue (Fig. 6). There are three major directions assumed for strengthening GIS related teaching/training to improve the general level in GIS competence among forestry specialists:

1. GIS and related courses for University students of all levels. Bachelor degree students of Forest and Ecology faculty have mandatory GIS introductory course since 2004. The 3 credit course includes lectures on GIS basics, data models, geo-referenced and thematic



- maps, field measurements, etc).
- 2. Digitizing and integration of all collected information (e.g. scanning and georeferencing of paper maps).
- 3. On-screen interpretation of new boundaries of forest compartments by forest inventory engineers. The same person is checking the interpretation in the field and finalizes the compartment level GIS database later.
- 4. Development of initial version of forest compartment GIS database and printing-out of sketch maps for field surveys.
- 5. Conventional field survey, utilising some modern GIS related tools, like GPS, web based inspection of inventory results.
- 6. Finalization of forest compartment GIS database, development of cartographic elements, and calculation of some specific attributes (e.g. area, unique IDs), mapping, etc. using conventional techniques.

OLD INVENTORY IMAGES CADASTRIAL Printing field sketch maps

Fig. 3. Main stages of a technology to develop forest resource GIS database in Forest Inventory and Management Planning Institute

Current GIS system is based on ESRI ArcGIS, ArcSDE and MS SQL Server. It manages more than 1,3 Mil. of polygon (just forest compartments), around 4 Mil. of linear and around 1,5 Mil. of annotation features

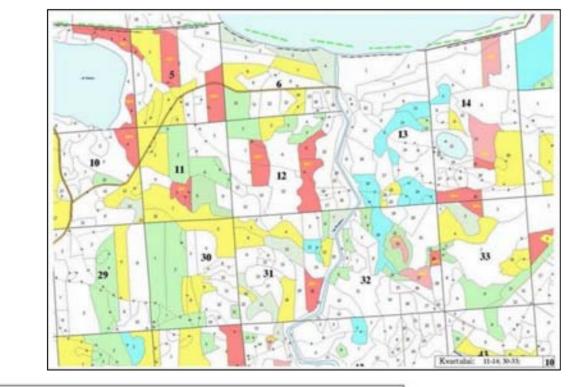
3. What does it contain?

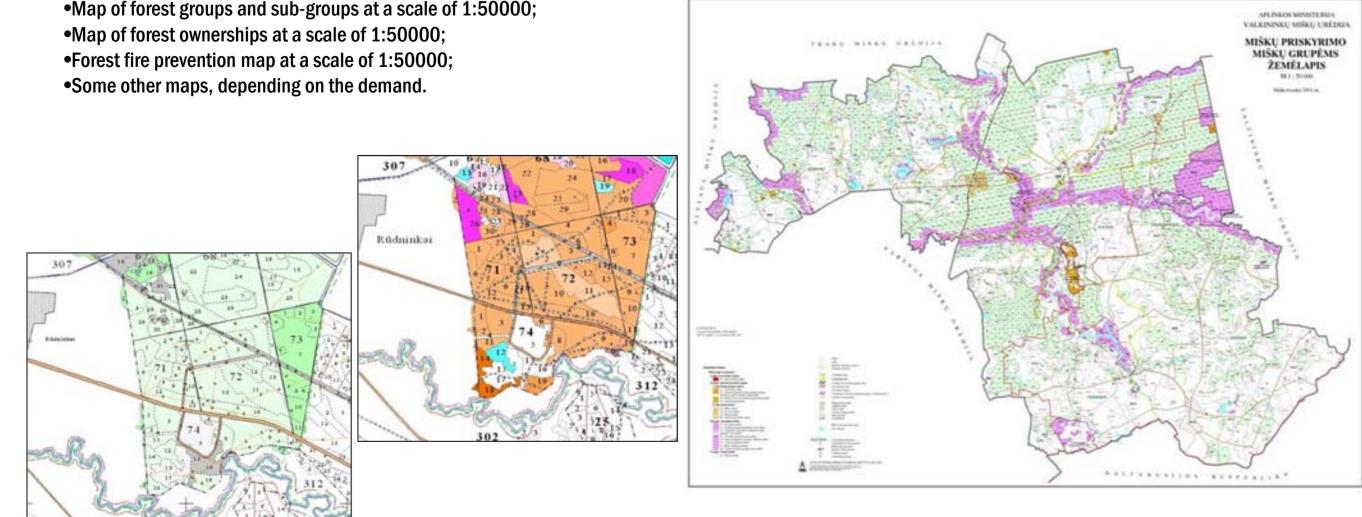
There are two types of maps that are output from a GIS in Lithuania:

 Formal maps for a mass user developed following some cartographic conventions. •Informal maps or charts to visualize and analyze geographic forest related data.

The forest resource GIS database as it is can be accessed just by very limited number of potential users that have needed hardware, software and competence. The are some options to query and observe it using web based solutions, as the VMTGIS, developed by the State Forest Service. However, the set of standardized forest maps remain main solution to make the GIS information accessible for a possibly wider audience (Fig. 4). The following is some summarized list of standard forest maps developed within the frames of forest inventory and management planning:

 Basic forest map at a scale of 1:10000; •Forest stand map at a scale of 1:20000, indicating prevailing tree species and age; •Forest stand map at a scale of 1:20000, indicating forest sub-groups and forest protection regimes; •Map of forest blocks at a scale of 1:10000, indicating prevailing tree species and age; •Map of forest blocks at a scale of 1:10000, indicating planned silvicultural treatments; •Administrative map of forest enterprise at a scale of 1:50000; •Map of forest groups and sub-groups at a scale of 1:50000; •Map of forest ownerships at a scale of 1:50000; •Forest fire prevention map at a scale of 1:50000; •Some other maps, depending on the demand.





GIS databases, GIS analysis, as well as brief review of major GIS related projects in the field of natural resource management. ArcGIS (University Campus license) software is introduced during the practical training sessions. All basic functions as well as some forestry GIS applications are exercised. Introductory GIS course is followed by more indepth studies during Master studies. Master degree GIS course differs slightly for the students from different departments, but, in general, the curriculum of Geographic Information Systems for Forestry/Environment includes: design and development of spatial databases, geostatistics and surface modeling, web-GIS with special focus on GIS as geo-information science. ArcGIS (ArcInfo) with its modules is used as a tool for

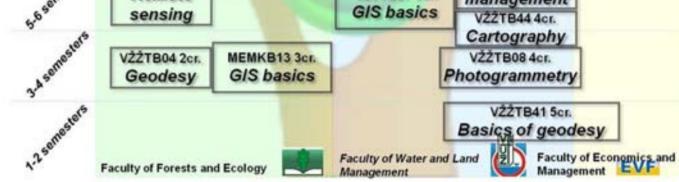


Fig. 6. GIS related courses at the Lithuanian University of Agriculture

practical training. The training itself is based on several practical exercises with the use of advanced GIS tools. And, finally, the most advanced GIS curriculum is offered for doctoral students. It is usually tuned to meet the specifics of each student, but, in general, it includes the same topics as for Master students (for doctoral students, who did not have this course before) plus a small scale research project based on the use of GIS techniques.

2. Special training of University teachers and researchers in order GIS to become an integral part of other courses and research projects. There are several objectives of such approach. First of all, GIS is a powerful tool to enhance the research capabilities of teachers and researchers, dealing with different aspects of natural, social, and human-made phenomenon, improve their image. Next, there are quite many other courses, which can incorporate advantages of GIS-aided solutions, thus, make the student to deal with GIS on an everyday base. 3. Extension education. One of the main tasks for the University is set at the moment to provide former graduates with general level competence in using GIS for possible their every-day activities, actually, to guarantee an opportunity for them to gain the same competence as current graduates. So, special courses are designed for extension students including possibilities for distance education.

## 5. GIS as geographic Information Science

GIS-aimed or GIS-based research projects, new graduate and post-graduate students specializing in the fields under discussion are expected to facilitate the promotion of general level of GIS in forestry. Forest may be considered as a geographic phenomenon, thus any research in the field of forestry finds some use of Geographic Information Science. GIS is used or even studied in Mater thesis since 1998. Today, most of Master degree research includes some aspects of GIS, even if this is scientific representation of the results in a form of map or chart. Currently, there are 4 forestry doctoral students, directly dealing with the geomatics and at least 2 times more using GIS for their own research. Biannual scientific conference "Rural Development" of Lithuanian University of Agriculture has a separate section for Geomatics, offering a forum for all scientists active in this field

Scientific Committee		
Charperson – prof. dr. Nabl. Romunitas Deltuvas Renzo of the Lithuanian University of Agriculture Vice-dharperson – prof. dr. Jonas Cagilias Woel-Rozzi of the Lithuanian University of Agriculture Members: Prof. dr. Vilja Alekonevičene (Lithuanian University of Agriculture) Prof. dr. Rojintas Augustalis (Lithuanian University of Agriculture) Prof. dr. Josef Cosenerus (Lithuanian University of Agriculture) Prof. dr. Norther Kamasofi (Lithuanian Kowenty of Disence) Prof. dr. Norther Kamasofi (Lithuanian Academy of Disence) Prof. dr. Roman Kissel (University of Rostock, Germany) Prof. dr. Roman Kissel (Lithuanian Cowenty of Agriculture) Prof. dr. Rosto Sarasskis (Lithuanian University of Agriculture) Prof. dr. Rosto Sarasskis (Lithuanian University of Agriculture) Prof. dr. Rosto Sarasskis (Lithuanian University of Agriculture) Prof. dr. Rosto Vinskies Lithuanian University of Agriculture) Prof. dr. Rosto Vinskies Lithuanian University of Agriculture) Prof. dr. Nabit Vitabi Vinskies Lithuanian University of Agriculture) Prof. dr. Asita Vitabi Vinskies Lithuanian University of Agriculture) Prof. dr. Sebastes Cond. (Lithuanian University of Versities Sant-Quertin-en-Tirelines, France) Dr. Marus Lazlins (European Commission)	LITHUANIAN UNIVERSITY OF AGRICULTURE In cooperation with LATVA UNIVERSITY OF AGRICULTURE UNIVERSITY OF WARMA AND MAZURY IN OLISITIN SUMMERSITY OF WARMA AND MAZURY IN OLISITIN SUMMERSITY OF AGRICULTURA SCIENCE MINISTRY OF AGRICULTURAL SCIENCE MINISTRY OF AGRICULTURAL SCIENCES LITHUANAN ASSOCIATION OF AGRICULTURAL SCIENTISTS LITHUANAN ASSOCIATION OF AGRICULTURAL SCIENTISTS	This Conference is amed at providing interdisciplinary scientific discussion, presenting new ideas for nural development processes in the context of global changes. The main topics of the Scientific Conference: 1. The opportunities and challenges for agriculture and rural development Effects of Global Economic Crease on the App-Food Industry and Rural Economics. Development of Local, Regional and Global Apricultural Markets Changes of Accounting and Finance in Rural Development Impact of Global Changes on Agricultural and Rural Business Development Management of Endogenous and Ensigenous Resources for Rural Development Capacity Building for Local Leaders and Institutions Opportunities of Agriculture and Rural Development Policy 2. Engineering and Environment of Biosystems Agricultural Machinery and Technologies Power and Transport Machines Power and Transport Machines Reseable Energetos Reseable Energetos Technology and Environmental Safety 3. Adaptation of Forests and Forestry to Global Changes
Registration: For registration please fill in the registration form provided in the Conference website: www.loculthoral_development and send it by email to regist development2011@could	THE FIFTH INTERNATIONAL SCIENTIFIC CONFERENCE	Response of Forest Ecosystems to Global Changes     Forest Management and Planning in Changing Conditions     Forestry Services for Changing Society Needs     Multisurpose Wildle and Clame Management
Registration fee: The fee should be paid until October 31°, 2011. The fee will amount to: in case 1 is paid before September 30° 100 EUR in case 1 is paid after September 30° 100 EUR for accompanying person 70 EUR	RURAL DEVELOPMENT 2011	Importation and outer that against the second
Registration fee covers the Conference proceedings, online breaks, kinch and evening-party	in global changes	<ol> <li>Environmental Problems in Current Agricultural Technologies</li> <li>Integrated Pest Management and Biodiversity Changes in Agrobiocenoses</li> </ol>
expenditures. The costs of accommodation, cultural (social) programme and transport should be osvered by the participants of the Conference.	24 - 25 <sup>th</sup> November, 2011	Influence of New Agricultural Methods on Landscape Changes     Novel Strategies in Animal Husbandry     Modelm Trends in Organic Agriculture
Important dates and deadlines: June 15 <sup>o</sup> , 2011 Pre-registration and paper submission September 10 <sup>o</sup> , 2011 Information on paper acceptance November 20 <sup>o</sup> , 2011 Publishing of the Conference proceedings	INVITATION	Environmental Problems in Crop and Sol Management     Sustainable Technologies in Production of Raw Food Materials     Management of Water Resources in the Face of Global Warming and Life Quality
Payment of participant's five is available in EUR and has to be sent to: Bank's name: AB 308 Bankas. SWRFT (BRC: CBINET, 24: IBAN: LTBS 7044 0400 0200 0801 Bank's address: Gedimino pr 12; LT-01103; Vinius, Lithuania Plasas, define the purpose of payment: Runal development 2011		New Actuate to Water Management in Rural Areas     Improvement of Impaction and Dischage Systems     Water Supply and Wastewater Treatment in Rural Areas – People and Nature Friendly     Subtions     Sustainable Use and Management of Water Resources     New Challenges for Renewable Hydro-Energy     Technical State of Hydroxic Structures and Strategy of Their Further Exploitation
For additional information contact Securary of conference Antanas Karbauskas Pacuty of Contonics and Management Tel: +370-37-752250, Fai: +370-37-788117		Rural Application of Advanced Geomatical Solutions     Modern Techniques of Geographic Data Acquisition     Theoretical and Methodological Aspects of Spatial Analysis and Medeling of Rural/Lirban

**Requirements for paper preparation** 

1. Extent: Paper should be of 4 to 6 pages, including abstracts and list of literature (A4 format). 2. Structure: Title, first name(s) and family name(s) of the author(s), institution, abstract (not less

than 500 press marks), introduction (aim of the investigation, tasks, object and research method results of research, conclusions, list of literature and data about the author(s). Insults of research, conclusions, list of literature and data about the author(s).
Requirements for the text:

Test editor – Microsoft Wort, Font – Times New Roman;
All margins – 20 mm;
Title of presentation – 14 pt. Bold;
Author's first name and family name – 12 pt. Bold;
Author's first name and family name – 12 pt. Bold;
Author's first name and family name – 12 pt. Bold;
Author's first name and family name – 12 pt. Bold;
Author's first name and family name – 12 pt. Bold;
Author's first name and family name – 12 pt. Bold;
Author's first name and family name – 12 pt. Bold;
Title of Introduction – 10 pt. Bold;
Test of Introduction – 10 pt. Bold;
Title of Introduction – 10 pt. Bold;
Title of Introduction, author's first name and family name, institution, titles of chapters should be aligned to the laft.
Title of Introduction, author's first name and family name, institution, titles of chapters should be aligned to the laft.
Title of Introduction, author's first name and family name, institution, titles of chapters should be aligned to the laft.
Title of the formulae – 10 pt. Normal;
Title of the formulae – 10 pt. Normal;
Main symbols of the formulae – 10 pt. Normal;
Titles of the laft.
Oraphics and daths should be made in Excel program; notes under the pictures; titles of graphics, datas and notes under them – 9 pt. Normal;
Titles of the latt of References – 5 pt. Boid; the test – 5 pt. Normal;
Titles of the latt of References – 5 pt. Boid; the test – 5 pt. Normal;
Litt of references whold be made accounting to the bibliography requirements that are presented in the Conference wholds to inclusion formal (one pactoria, authors.html); Text of references – 5 pt. Normal;
Ditte of references whold be made accounting to the bibliography requirements that are presented in the Confer

4. Data about the author: first name and family name – 9 pt, Bold, author's affiliation and institution postal and e-mail addresses, telephone and fax numbers, fields of research interests and other important data at author's discretion – 9 pt, Normal.

Papers should be sent by e-mail: cural development2011;ttizuu h till 15\* of June, 2011.

The papers are the subject of anonymous review. Having received the registration fee, the papers that fulfil the regurements are published in the Proceedings of the 5th International scientific conference "Rural Development 2011" (Volume 5, ISBN 1822-3230). The proceedings will be referred in database of ISI Conference Proceedings Cration Index – Science, Social Science & Humanites and in Business Source Complete (EBSCO). The papers will not be additionally edited

Detailed information on paper preparation, the Conference, annual to Kaunas, accommodal outural programme and all operative news are available in the Conference websit www.inus.htural\_development(double underline between the words "rural" and "development")

Addem Techniques of Geographic Data Acquisition Theoretical and Methodological Aspects of Spatial Analysis and Modeling of Rural/Urban Environments The best GIS and Remote Sensing Educational Practice

Fig. 4. Standard forest maps developed within the frames of forest inventory and management planning

Universiteto str. 10, Akademija, LT - 53301, Kaunas del, Lithuania

Akademila, 201

Sales and and

# 6. In conclusion

E-mail rural development2011@box.lt. Postal address Faculty of Economics and Management

The objective of using GIS in forestry or other areas has not always been to develop a nice looking map, however the final judgments are often based on the quality of illustrations...



G.MOZGERIS\*, M. PALICINAS\*\* \*) GIS Education and Research Centre, Lithuanian Univ. of Agriculture, Studentų Str.13, LT-53361 Akademija, Kaunas region, Lithuania, gintautas.mozgeris@lzuu.lt \*\*) Lithuanian Forest Management and Inventory Institute, Pramones pr 11a, LT-51327, Kaunas, Lithuania, misa@lvmi.lt



www.giscentras.lt and www.lvmi.lt